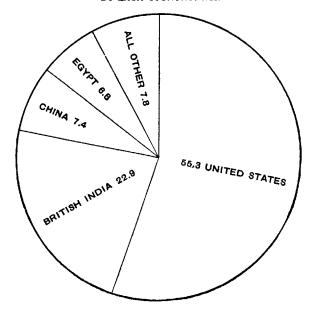


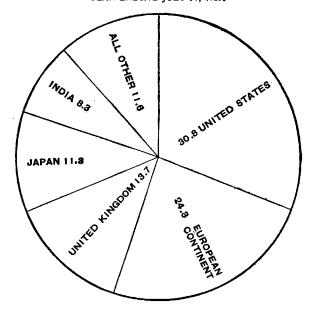
## COTTON.

PLATE	PLATE.
No.  Relative importance of the several countries in the production and consumption of cotton—  (1. Proportion of world's mill supply of cotton contributed	No. 367 Georgia and South Carolina. 368 North Carolina and Tennessee.  Texas.
by each country: 1922.  362 2. Proportion of total consumption of cotton, by countries, year ending July 31, 1923.	369 { Per cent of cotton grown in each state, crop of 1922. 370 {1. Cotton ginnings to specified dates: 1905-1922. 2. Area and yield of cotton: 1893-1922.
3. Cotton production in specified years: 1790-1922.  Cotton-producing area of the United States in 1922, and center of production: 1859, 1879, 1906, 1910, 1912,	371 Cotton consumed, by months: September, 1912, to July, 1923. 372 Cotton stocks, by months: September, 1912, to July,
1914, 1916, 1918, 1919, and 1922 (map). Cotton ginned, by counties: 1922 (maps)— 364 Mississippi and Alabama.	1923. 373 Cotton imports, by months: September, 1912, to July, 1923.
365 Arkansas and Oklahoma. 366 Louisiana and Florida.	374 Exports of domestic cotton, by specified countries and by months: September, 1912, to July, 1923.
(402)	

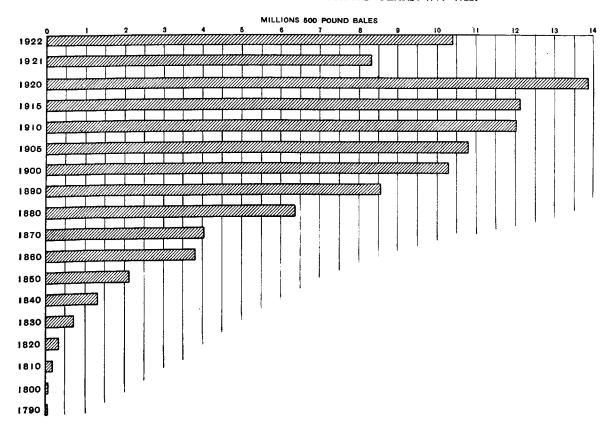
#### RELATIVE IMPORTANCE OF THE SEVERAL COUNTRIES IN THE PRODUCTION AND CONSUMPTION OF COTTON.

1. PROPORTION OF WORLD'S MILL SUPPLY OF COTTON CONTRIBUTED 2. PROPORTION OF TOTAL CONSUMPTION OF COTTON, BY COUNTRIES, BY EACH COUNTRY: 1922. YEAR ENDING JULY 31, 1923.





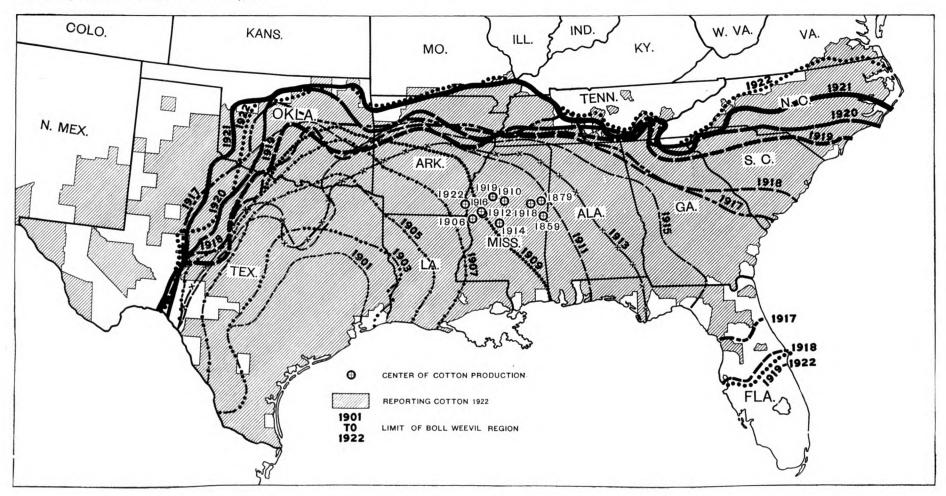
## 3. COTTON PRODUCTION IN SPECIFIED YEARS: 1790-1922.

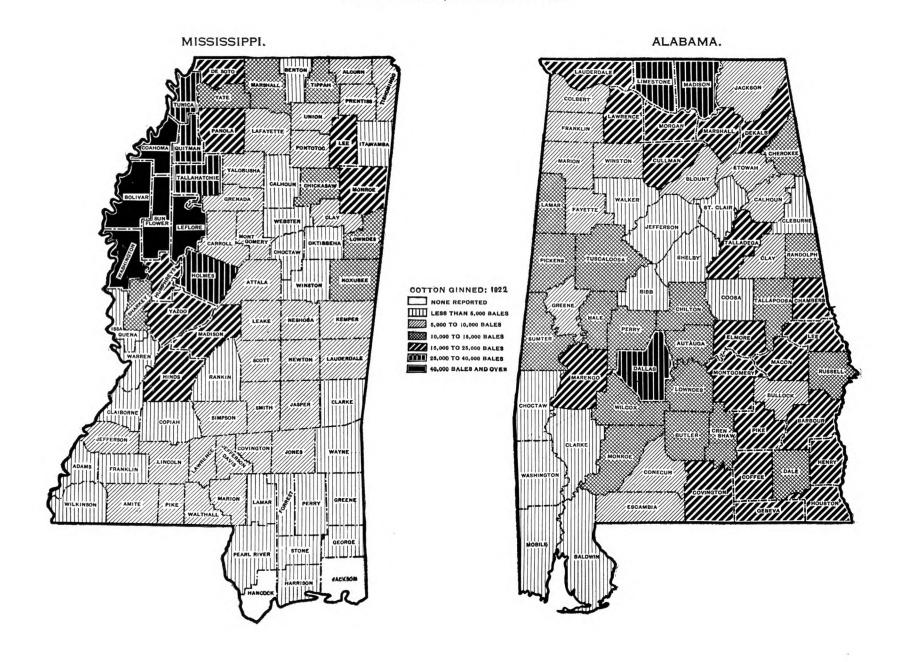


(403)

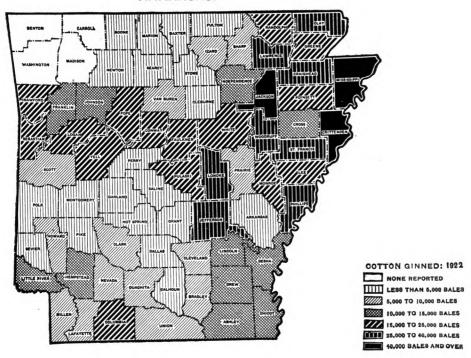
## COTTON-PRODUCING AREA OF THE UNITED STATES IN 1922, AND CENTER OF PRODUCTION: 1859, 1879, 1906, 1910, 1912, 1914, 1916, 1918, 1919, AND 1922.

The center of production in 1859 was approximately 13 miles southeast of Macon, in Noxubee County, Miss.; in 1879 it was 11 miles south of Columbus, in Lowndes County; in 1906 it was 5 miles northeast of Mayersville, in Isaaquena County; in 1910 it was 3 miles southwest of Vaiden, in Carroll County; in 1912 it was 2 miles north of Midnight, in Sharkey County; in 1914 it was 1 mile northwest of Sharpsburg, in Madison County; in 1916 it was 16 miles southeast of Arcola, in Washington County; in 1918 it was 6 miles southeast of Sturgis, in Oktibbeha County; in 1919 it was 5.6 miles northeast of Greenwood, in Leflore County, Miss.; and in 1922 it was 5 miles northeast of Mayersvillage, in Chicot County, Ark.

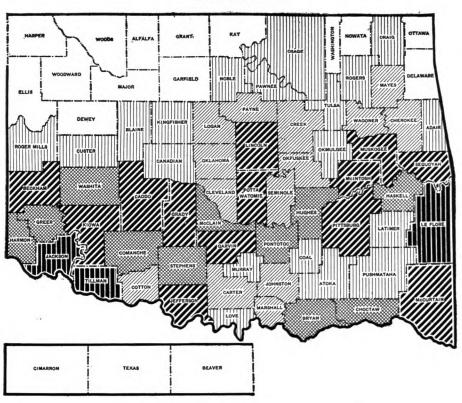




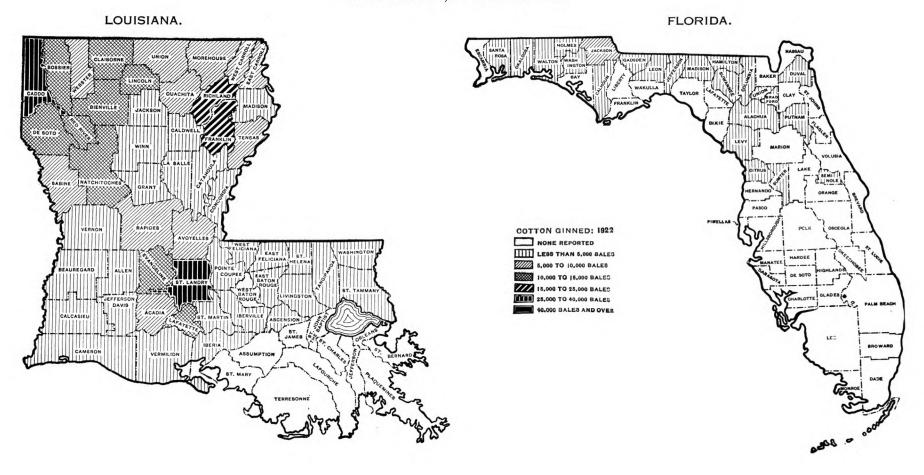
#### ARKANSAS.

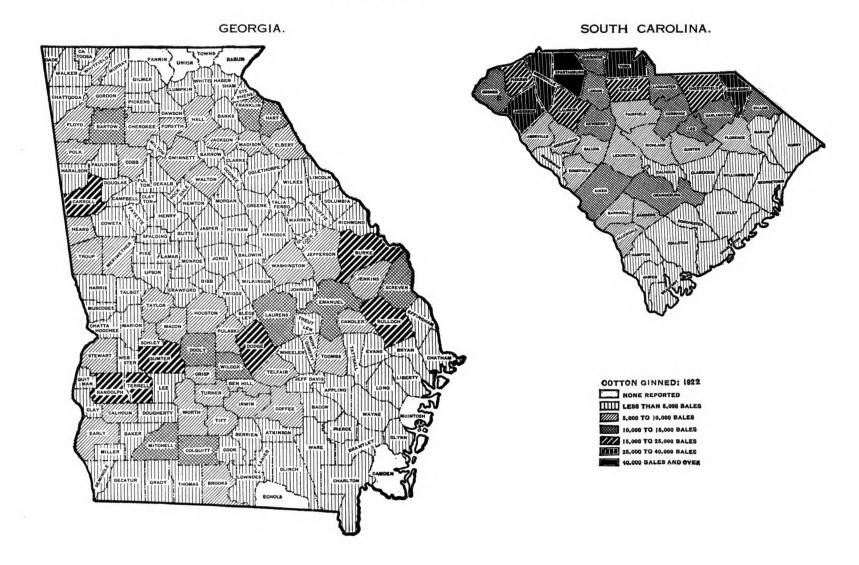


#### OKLAHOMA.

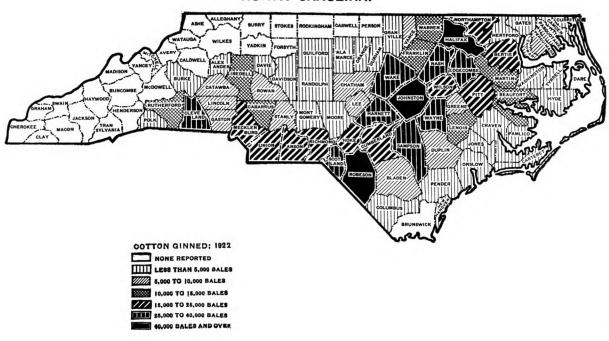


(406)

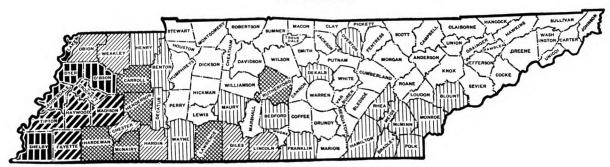




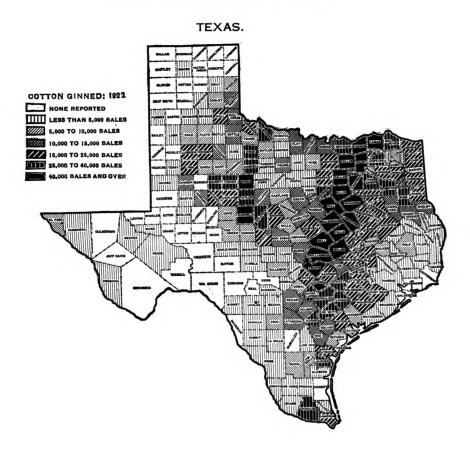
#### NORTH CAROLINA.



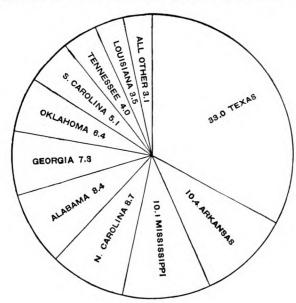
#### TENNESSEE.



(409)

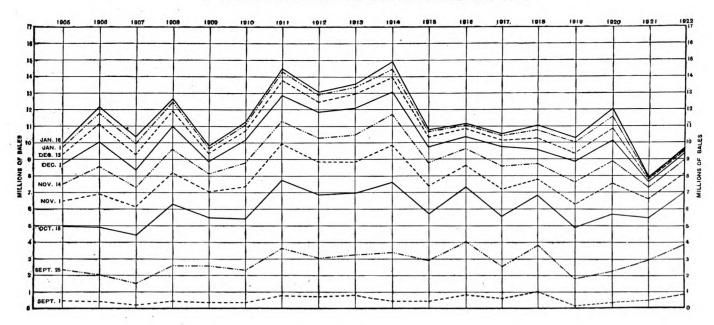


PER CENT OF COTTON GROWN IN EACH STATE, CROP OF 1922.

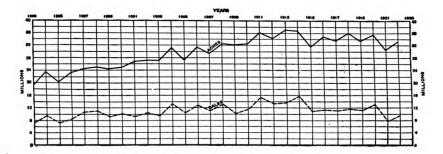


(410)

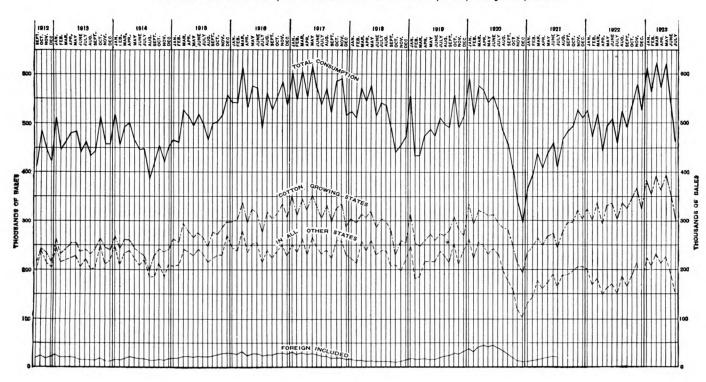
#### 1. COTTON GINNINGS TO SPECIFIED DATES: 1905-1922.



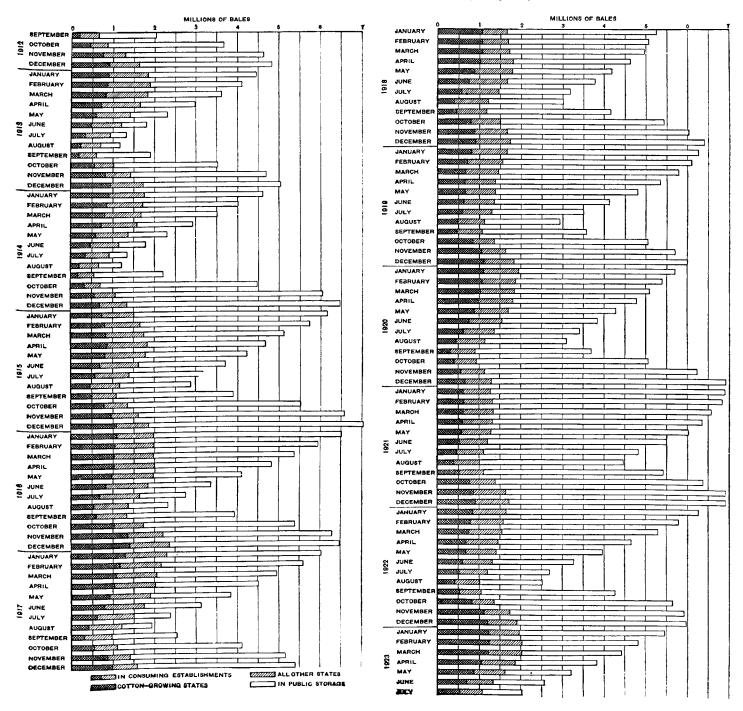
#### 2. AREA AND YIELD OF COTTON: 1893-1922.



## COTTON CONSUMED, BY MONTHS: SEPTEMBER, 1912, TO JULY, 1923.




## COTTON STOCKS, BY MONTHS: SEPTEMBER, 1912, TO JULY, 1923.



723°—24†-—27

#### COTTON IMPORTS, BY MONTHS: SEPTEMBER, 1912, TO JULY, 1923.



# EXPORTS OF DOMESTIC COTTON, BY SPECIFIED COUNTRIES AND BY MONTHS: SEPTEMBER, 1912, TO JULY, 1923.

